

North Carolina Department of Cultural Resources

State Historic Preservation Office

Ramona M. Bartos, Administrator

Governor Pat McCrory Secretary Susan Kluttz Office of Archives and History Deputy Secretary Kevin Cherry

November 5, 2013

Marvin Brown URS Corporation - North Carolina 1600 Perimeter Park Drive Morrisville NC 27560

Morrisville NC 2/560

Piedmont Triad International Airport, Northwest Taxiway and Site Development, Guilford County,

ER 13-1261

Dear Mr. Brown:

Re:

Thank you for meeting with our staff on October 21, 2013, concerning the above project and for presenting the reconnaissance level inventory of potential historic properties.

As discussed at that meeting, we concur that at this time no additional survey work is warranted and that, barring additional information to the contrary, the following properties are *not* eligible for listing in the National Register of Historic Places:

GF8825 GF8825 GF8826

GF8828

- Barn at Pleasant Ridge Golf Course, 1518 Pleasant Ridge Road;
- House, 6647 Old Oak Ridge Road;
- House, 6421 Old Oak Ridge Road;
- House, 6415 Old Oak Ridge Road;
- House, 708 North Regional Road; and,
- Cain Farm, 7099 Caindale Drive.

Accordingly, we are aware of no historic properties that would be affected by the proposed project.

The above comments are made pursuant to Section 106 of the National Historic Preservation Act and the Advisory Council on Historic Preservation's Regulations for Compliance with Section 106 codified at 36 CFR Part 800.

Thank you for your cooperation and consideration. If you have questions concerning the above comment, contact Renee Gledhill-Earley, environmental review coordinator, at 919-807-6579 or renee.gledhill-earley@ncdcr.gov. In all future communication concerning this project, please cite the above referenced tracking number.

Sincerely,

Ramona M. Bartos

Rence Bledhill-Earley

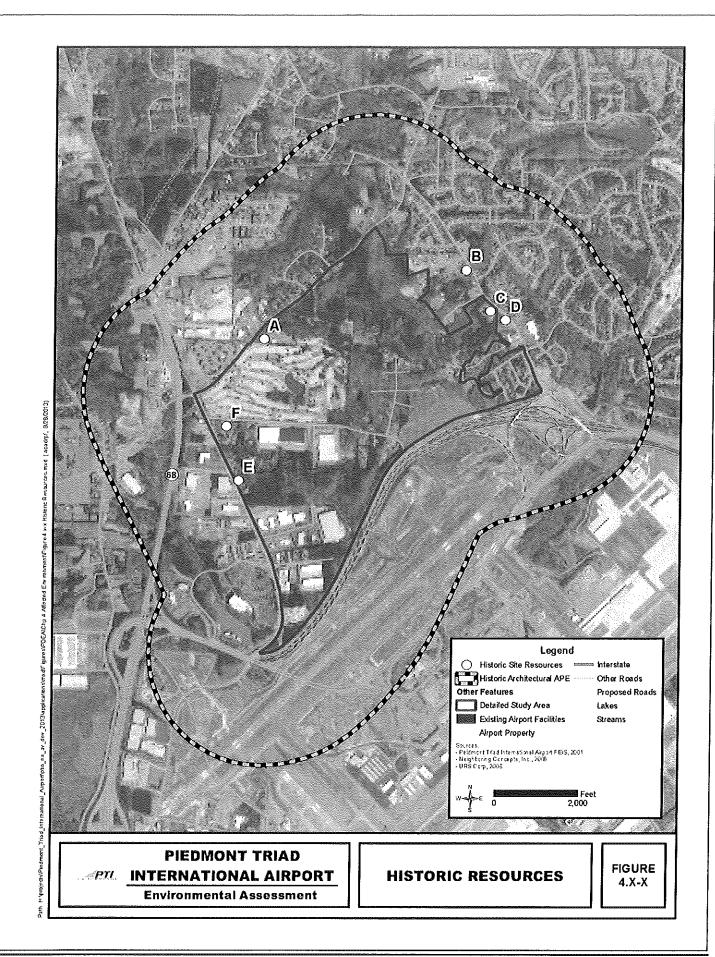
Reconnaissance-Level Inventory of Potential Historic Resources

Northwest Taxiway and Site Development,
Piedmont Triad International Airport,
Guilford County
Environmental Assessment
(ER 13-

Prepared by: URS Corporation – North Carolina


Presented to:
North Carolina Historic Preservation Office

October 21, 2013



Resource A-1518 Pleasant Ridge Road (at Pleasant Ridge Golf Course), Greensboro:





Resource B – 6647 Old Oak Ridge Road, Greensboro:






· C - 6421 Old Oak Ridge Road, Greensboro:





Resource D – 6415 Old Oak Ridge Road, Greensboro:



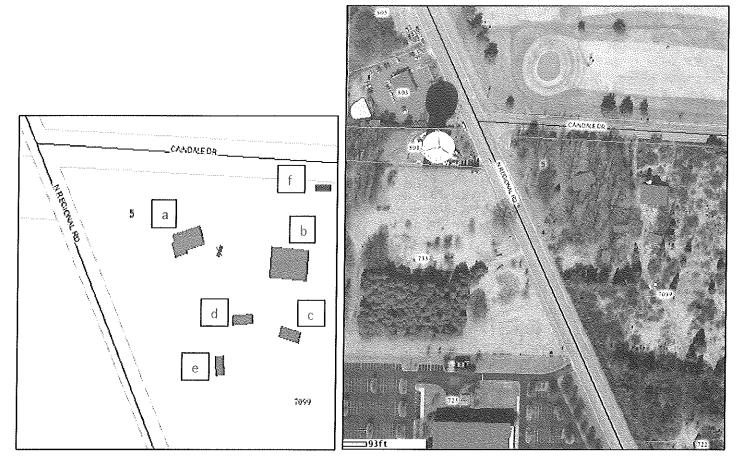


Resource E -708 North Regional Road, Greensboro:





Resource F - 7099 Caindale Drive, Greensboro:



Formerly property of Robert Hugheston Cain (1898-1979) and wife Abbie Dale Cain (1900-1983); acquired by airport from heirs

Cains are buried at Ai Methodist Memorial Church, Oak Ridge, Guilford County

Not located in Greensboro city directories of 1940s-1960s, but identified in 1930 and 1940 federal census schedules:

- In 1930 Robert Cain (32) and wife Abbie (29) live in Friendship Township; Robert is a farmer; they have 6 children.
- In 1940 Robert H. Cain (42) and wife Abbie D. (37) live in Friendship Township; Robert is a farmer; his house is valued at \$2,500; they have 10 children.

HOUSE (a on map)

